Field-Map



catalogue

Field-Map is a product of IFER - Monitoring and Mapping Solutions, Ltd.

IFER - Monitoring and Mapping Solutions, Ltd. Čs. armády 655 254 01 Jilove u Prahy Czech Republic www.ifer.cz www.field-map.com

Contents

What is Field-Map3
Practical information3
Field-Map technology description5
Flexible database structure5
Support for measurement devices6
Import/export functionality7
Field navigation
Mapping9
Tree measurements
Repeated measurements13
Validation of data14
User-developed extensions and scripting14
Synchronization14
Data processing tools15
Field-Map software17
Field-Map Project Manager (FMPM)18
Field-Map Data Collector (FMDC)19
Field-Map Stem Analyst (FMSA)21
Field-Map Inventory Analyst (FMIA)22
Field-Map Custom Applications23
Field-Map hardware25
Hardware components
What is IP46
Territorial representatives and dealers



What is Field-Map

Field-Map is a system for computer aided field data collection with primary emphasis to forestry.

It is a highly flexible system. Its use starts from the level of single tree measurement, through the level of research or inventory plot, up to the landscape level. Field-Map has been designed primarily for the purposes of forest inventory but it has functionality for a number of different field data collection tasks like forestry mapping, attributing forest stands for forest management planning, carbon offset monitoring, landscape mapping, standing volume assessment, measurement of research plots, inventory and monitoring of nature reserves, etc.

Field-Map product line combines flexible realtime GIS software with electronic equipment for mapping and dendrometric measurement.



Field-Map system has been originally developed for the purpose of the national forest inventories. Currently it is the only software and hardware solution that is being used in numerous national forest inventories (NFIs).

The idea behind Field-Map for NFIs is a continuous development of the software product, which is flexible enough to cover all requirements of various NFI methodologies. Such a solution is significantly more efficient than costly development and maintenance of a specific solution in individual countries.

Another very important aspect of Field-Map is the support of multiple field teams. The largest project is represented by the National Forest Inventory of Russian Federation with nearly 300 field teams.

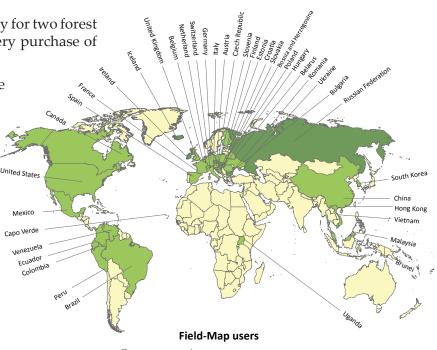
Practical information

Training of the Field-Map technology for two forest engineers is free of charge with every purchase of Field-Map bundle.

New versions of the software are released every year. One year of free technical support including software upgrades is provided with every Field-Map bundle license. Software updates and ^{United States} demo versions can be downloaded from the web pages www.fieldmap.com.

Technical support using hot line via e-mail, phone or fax is available to Field-Map customers. Web pages for technical support, on-line help and many scripting examples are **www.support.field-map.com**.

The guarantee period for the software is two years, for the hardware part it is one year.



🌽 Field-Map users 🛛 🎥 Field-Map used in National Forest Inventory





Field-Map technology description

Flexible database structure

Field data collection projects such as forestry monitoring, measuring and mapping are based on well defined methodology of field observations. In order to fulfill various requirements of a particular field data collection project Field-Map provides a number of elements that enable complete adjustment of field database. Some features (e.g. special attribute types or multiplot approach) are specific for Field-Map and qualify it for a wide range of different data collection projects up to the most complex ones e.g. national forest inventory projects commonly containing hundreds of attributes in tens or even hundreds of tables.

- User-defined database structure: user-defined data collection methodology = database structure = Field-Map project. Field-Map project also contains metadata describing the structure and content of the database.
- Relational hierarchical database = multiple layers arranged in tree-like database structure supporting one-to-many, one-to-one and many-to-one relationships
- Multiple layers in each Field-Map project, multiple attributes for each layer
- Various attribute types (numeric, alphanumeric, memo, logical, date, time, picture/photo, video, voice memo)

- Attributes with lookup list for easy and errorfree input of data particularly useful for keyboard-less field computers (usually about 80% of attribute values are entered using lookup lists)
- Advanced attributing (height, diameter, counter, line length, lookup lists, conditional lookup lists, quick switch on/off of lookup list items, default values)
- Multi-plot approach
 Multiple plots/sites=multiple implementation of the methodology for number of plots/sites
 - Multiple plots in single database (e.g. thousands of plots of a forestry monitoring project)

Easy management of multi-plot and multi-team projects

- Any-time database structure customization without losing existing data
- Industry-standard data formats used for data storage (ArcView shapefiles for map entities, FireBird, MS Access or MSSQL for attributes)

Support for measurement devices

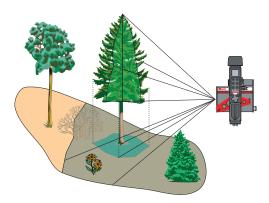
Field-Map is based on efficient use of electronic or traditional measurement devices such as laser range-finder, electronic compass, GPS or electronic caliper. Field-Map natural and easy combination of measurement devices with the data storage and computing facilities of field computer enables user to obtain maximum effect from the technology.



Typical hardware components of Field-Map set

Field-Map supports a broad range of electronic measurement devices. The main equipment, which is usually the most important for forestry mapping and measurement, is a combination of laser rangefinder + electronic inclinometer + electronic compass (RIC). Field-Map fully exploits the potential of RIC to measure distances and vertical and horizontal angles for threedimensional mapping of forest structure.

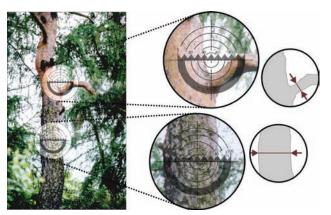
GPS is used by Field-Map both for navigation and mapping. A combined use of GPS and RIC as managed by Field-Map software enables to solve mapping, navigation and measurement tasks in forestry conditions, i.e., under the canopy where GPS commonly does not work well. Field-Map is the only software product which fully supports optical scope for remote diameter



Typical use of the laser rangefinder + electronic inclinometer + electronic compass for forestry – mapping, tree height measurement, upper tree diameter measurement, stem profile measurement, crown projection mapping, crown profile delineation

measurement. Using optical scope mounted on laser range-finder allows measuring tree diameter at any height. Field-Map supports measurement of single diameters and also measurement of whole stem profiles.

Additional supported equipment such as electronic calipers for tree diameter measurement



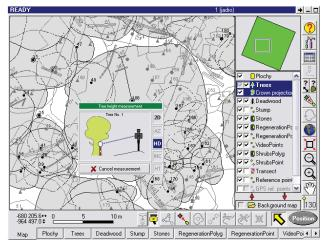
Measurement of upper stem diameter and branch diameter

or geodetic equipment such as LTI angle encoder or Leica or Sokkia tachymeters might be used.

Field-Map can be used on PC compatible computers (MS Windows 95, 98, 2000, XP, Vista, 7), no extra hardware parameters are required. Field-Map requirements do not exceed the requirements of the MS Windows OS itself. Field-Map has been specifically developed for keyboardless field computers that are operated by pen. It can be also used on computers with monochromatic displays. In order to support real-time communication with measurement devices, field computer needs to provide Field-Map with at least one serial port (RS232, USB or Bluetooth).

Field-Map communication with external measurement devices is based on standard NMEA0183 protocol and in some cases (Leica and Sokkia tachymeters) on specific protocols. That means that Field-Map can support a broad range of different products, i.e. virtually any GPS on the market.

Field-Map settings provide user-friendly tools for connecting measurement devices. User-friendly approach to the use of measurement devices is further emphasized by the Measurement Assistant, which provides user with online animated help during measurement process.



Field-Map Measurement Assistant provides real-time help during field measurement

Field-Map benefits from the use of electronic measurement devices but it can also be used in conjunction with traditional measurement devices such as mechanical compasses, measurement tapes, hypsometers etc. In such a case the readings from the devices are entered to the computer by the operator.

Import/export functionality

Field-Map technology is often implemented into ongoing projects where large sets of data have already been collected. At the same time Field-Map usually represents a part of the overall technological solution and must be able to exchange data with other software solutions. Field-Map also provides multi-team support, i.e. ability of maintaining distributed database in a number of field computers operated by several field teams. Field-Map has the necessary functionality for those tasks.

Both mapping entities and attributes can be imported from existing databases with old measurements. An efficient wizard supports import of mapping entities (points, lines, polygons) with attached attributes from a number of different formats (ArcView Shapefiles, Digital exchange format dxf, Microstation design file dgn, Autocad drawing database dwg, ArcInfo Coverage). Specific Field-Map tools are available for pre-processing of mapping data, which are stored in database tables.

Another wizard is available for importing attribute information. Data of single tables or even sets of tables can be imported from different formats (MS Access, MS Excel, FireBird, dBase, ASCII text files) or even transferred via clipboard.

Field-Map database uses ArcView shapefiles for the storage of mapping data and FireBird, MS Access or MSSQL database for attributes. Thus the Field-Map native data can be directly used without any conversion. If other formats are required Field-Map offers export facilities of attribute tables to dBase, Excel, XML or ASCII text files. Mapping data are available in local Carthesian co-ordinates of projected co-ordinates and can be further processed for consequent use. Particularly the local co-ordinates can be automatically converted to selected map projections and data of number of plots (such as monitoring plots) can be combined into single Shapefile.

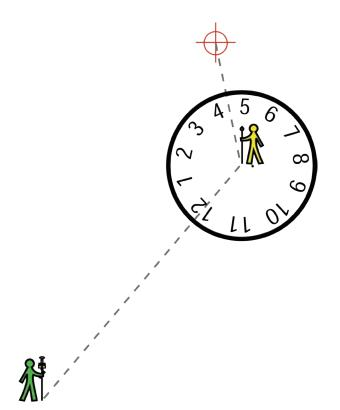
Teaming support is a very important feature for those cases when one data collection project is accomplished by a number of field teams. When the fieldwork is finished the newly collected data is transferred into the main database.

Field navigation

Navigation to target co-ordinates is one of the specific tasks of field data collection. The co-ordinates of target point (e.g. center of monitoring plot) are known, but the point cannot be identified in the field – it has to be found just by co-ordinates with reasonable accuracy.

GPS represents a good tool for navigation and it is fully supported by Field-Map. However, in forest conditions (i.e. under forest canopy and sometimes on slopes) GPS is commonly inefficient because of unavailable GPS signal or significantly increased measurement error.

Therefore Field-Map offers advanced navigation functionality combining use of GPS and laser rangefinder + electronic inclinometer + electronic compass (RIC) and selecting the appropriate equipment based on actual conditions. In practice it means that GPS is used for positioning and navigation in open areas and RIC is used under canopy. In order to make navigation with RIC efficient the so called clockwise navigation has been developed. This approach significantly increases fieldwork productivity and enables to switch between GPS and RIC whenever it is convenient.



Another advantage of Field-Map navigation methods is a support of optimized movement in the terrain. Under harsh conditions of dense young forest stands or inaccessible steep slopes it is possible to make "detours" and approach target point using easier passes.

In addition to measurement devices the navigation in Field-Map can benefit from existing maps. Orthorectified aerial photos or available vector or raster maps can be used as background maps in Field-Map and provide user with visual check of navigation.



Field navigation to target co-ordinates using GPS, laser rangefinder + electronic inclinometer + electronic compass and existing background maps (e.g. orthorectified aerial photo)

During navigation it is possible to save tracking line into selected line layer for further purposes. It is also possible to do other mapping (points, lines) during navigation. Thus it is possible to combine navigation with mapping functionality.

"Clockwise" navigation for laser rangefinder + electronic inclinometer + electronic compass. FM operator (green) says to the poleman (yellow) that the target point is located on 4:30

Mapping

Field mapping and visualization of point/line/ polygon layers represents an important part of Field-Map functionality. Field-Map has all functionality for creating and editing of digital maps in the field including attributing and advanced GIS functionality.

Mapping can be based on local Carthesian coordinate system or a selected map projection. The first approach is often used when mapping the interior of monitoring plots. In such a case the centre [0,0,0] is located in the plot centre and co-ordinates of other objects are related to this centre. The second approach benefits from Field-Map ability to support virtually any map projection worldwide. Parameters of map projections are predefined in Field-Map as well as parameters of geotransformation of WGS1984 geographic system into the projection. Geotransformation parameters as well as map projection parameters are user-defined and can be adjusted if necessary. Thus it is for instance possible to use different sets of geotransformation parameters for different parts of the country in order to increase accuracy. Map projection functionality of Field-Map enables using all measurement devices and obtaining final maps in projected co-ordinates directly on the screen of field computer during fieldwork.

Real-time creating and visualization of the produced map right in the field increases productivity and quality of the result.

Field-Map provides many useful features for visualization of field maps such as user-defined point and line symbols and labels that can be of fixed-size or scalable. During mapping Field-Map shows the actual position of the measurement equipment as well as e.g. traces of laser measurements. Zooming to user-defined or predefined scale, panning and showing the entire map are standard Field-Map features.

Together with edited layers Field-Map can present on the screen of field computer background maps with showing context. Field-Map supports many different raster and vector formats (ECW, TIFF, MrSID, ESRI Grid, Imagine, ERDAS GIS, Band Interleaved By Line, Band Interleaved By Pixel, Band Sequential, Sun Raster, IMPELL Bitmap, SVF, GIF, BMP, JPEG/JFIF, Shapefiles, Digital Exchange Format, MicroStation Design File, Autocad drawing database, ArcInfo coverage) and WMS. Field-Map works with point, line, polygon layers and special layer types such as trees, deadwood and transects. Additional layer types are derived from the basic ones and have additional features that are relevant for forestry projects.

Mapping procedure is user-friendly and straightforward. New points or lines can be added via pen sketching on the screen of field computer, passing measurement data from measurement devices or by direct entering of known co-ordinates. Points and lines can be moved or deleted. Free line editing using dragand-move of selected line segment by cursor is useful for on-screen digitizing.

Advanced mapping functions allow copying points and lines between layers, creating grids, buffers, parallel or offset lines, smoothed lines and closed traversing.

Field-Map supports building of polygonal layers and has all necessary functions for it. Automatic line snapping and functions for cleaning and building topologically correct polygons give possibility of work with lines and centroids/label points of future polygons during fieldwork. When polygon boundary mapping is finished then Field-Map can build polygonal layers and transfer attribute values to polygons. Efficiency of building polygons by Field-Map is further increased by the possibility of involvement of lines from different layers during data processing. Thus it is not necessary to duplicate lines in different layers.

During mapping of monitoring plots Field-Map benefits from its "continuous positioning". That means that equipment operator can freely move in order to, e.g., find the best view for mapping of new entity. Using a system of temporary reference points allows rapid georeferencing by shooting with laser to a reference point. It is not necessary to measure all entities from the center of the plot.

During mapping in dense forest with understorey Field-Map benefits from automatic re-calculation of slope distances to horizontal distances.

Prior to field mapping it is possible to lock individual attributes or whole layers (limited attributing, limited pen mapping, limited mapping). Thus it is possible to effectively manage the way of editing of data during fieldwork.

Tree measurements

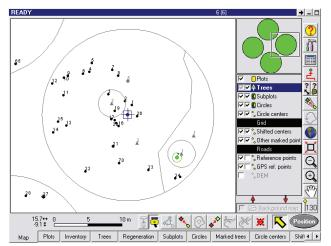
Field-Map has been developed primarily for forestry and it has a number of specific functions for tree measurement.

Field-Map supports user-defined shape and size of plot (polygonal, circular and rectangular plots; plots without mapping), fixed-size, variable-size, concentric circle, segmented plots, interpretation plots and templates.

Tree layer in Field-Map is the descendant of point layer with many additional features such as visualization of tree basal areas and crown projections in the map. Trees can have specific attributes such as diameter at breast height, tree height, stem volume, branch length, crown projection, crown surface or crown volume.

Tree position within a monitoring plot is mapped using laser rangefinder + electronic inclinometer + electronic compass (RIC) and reflector which is put to surface of the tree stem. Field-Map automatically checks whether the tree is inside/ outside the plot – it is not necessary to mark plot boundary in the field, the fieldwork is more efficient.

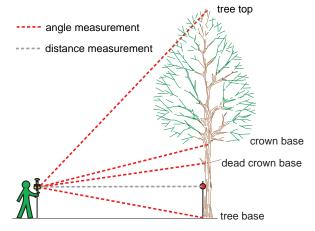
In those cases when trees are not visually marked it might be sometimes necessary to recover the tree number during fieldwork. Field-Map has a function for finding tree identity based on its position – select tree using laser.



Example of mapping tree position at segmented plot

Tree diameters can be recorded in the memory of electronic caliper and later downloaded into field computer. The other option is a wireless connection and online recording of tree diameters. In both cases the position of the trees in the map is adjusted upon a download of tree diameters. Tree position in the map represents a position of the center of the tree stem.

Tree height measurement uses laser rangefinder and electronic inclinometer for assessing horizontal distance to a tree and inclination to the top and bottom of a tree.



Tree height and crown base measurement

Field-Map has five different modes for tree height measurement:

1. **Distance using position** - distance to a tree is not measured but calculated from the known position of the equipment and position of the tree. This mode is suitable for less dense stands where several tree heights can be measured from one spot.

2. **Distance+base using position** - same as mode 1 + inclination to the stem base is calculated from known Z co-ordinates of the equipment position and position of the tree. This mode is suitable for stands with large trees often with undergrowth, where it is difficult to find a place from which both the bottom and the top of the tree are visible.

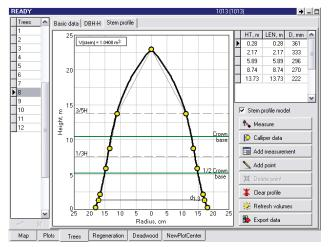
3. **Distance measurement** - distance and all inclinations are measured. Typically used in dense stands where frequent movement of the equipment is necessary in order to get a good view to tree tops.

4. **Distance+base using main pole** - same as mode 3 but the distance and inclination to the tree bottom is measured using a measurement pole. Suitable for dense stands where an extensible pole can reach above understorey.

5. **Direct height measurement** - uses built-in measurement procedure of LTI Forest PRO. Similar to mode 3.

For slanted trees it is possible to record the angle of a tree. Field-Map then automatically calculates both tree height (i.e. the shortest distance from the ground to the tree top) and tree length (i.e. the distance from the tree bottom to the tree top).

Tree volume can be calculated based on direct measurement of stem profile. Using measurement of series of diameters along the tree stem the stem profile is measured and the stem volume is automatically calculated.



Direct measurement of stem profile

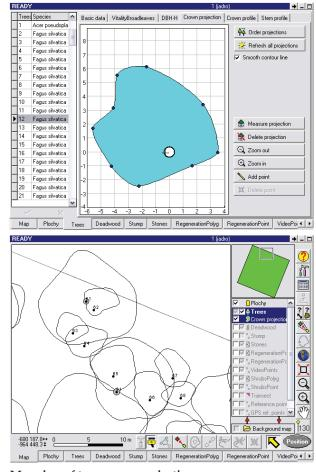
Tree volume can alternatively be calculated using existing volume tables or models. The parameters of volume equations are species specific.

Implementation of volume equations in Field-Map can be done using Field-Map scripting. The script automatically calculates tree volumes based on changing values of tree diameter at breast height and tree height, and stores the results in a predefined attribute.

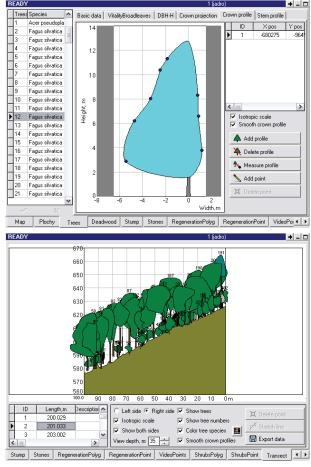
For projects where a more detailed description of forest canopy structure is required Field-Map provides a support for mapping of horizontal map projections and vertical crown profiles. Area of crown projection as well as surface and volume of the crown is automatically calculated by Field-Map.

More detailed measurement of tree branches is covered by Field-Map using measurement of branch diameters and branch length.

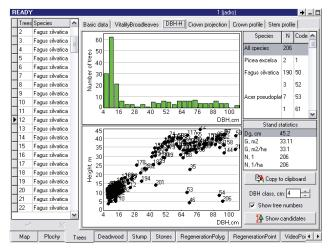
Main dendrometric characteristics can be visualized for monitoring plot and for individual tree species. It also includes the related basic stand/species characteristics (basal area, mean diameter, number of trees).



Mapping of tree crown projections

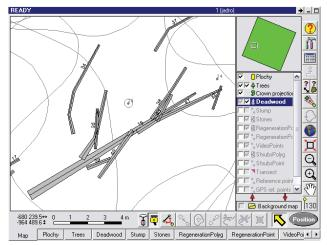


Measurement of crown profiles



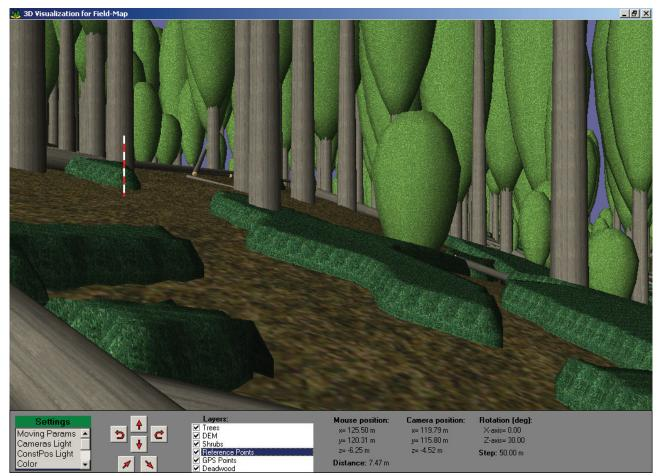
Visualization of tree diameter distribution, diameterheight relationship and calculated stand parameters

In addition to the standing trees Field-Map supports mapping and measurement of deadwood lying on the ground. Every piece of deadwood is represented by its central line and diameters related to the line vertices. Polygon delineating deadwood contours is stored in the map. As well as for standing trees the volume of deadwood is automatically calculated based on the measured data and individual pieces can be described by the set of user-defined attributes. Volume is automatically calculated based on length and diameters of deadwood segments. Field-Map can automatically "cut" deadwood piece at the plot boundary and calculate only the volume that belongs to the plot.



Mapping and measurement of deadwood

Field-Map 3D Forest represents an extension that has been designed for three dimensional visualization of Field-Map data. Data of mapping and tree measurement are taken directly from the Field-Map database.



Field-Map 3D Forest screen

Repeated measurements

Prior to fieldwork the data of previous measurement is downloaded into field database. It is possible to define the behavior of individual attributes: Attributes may or may not be verified. Verification can be performed either when entering the attribute value or at any time later on user's request.

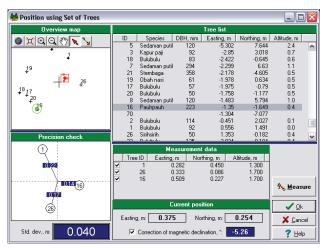
🔟 Copy Layer						_ 🗆 🔀
N	ew layers					
Old name(s) Trees_2010 Stems_2010 LargeTrees_2010	New name Trees_2015 Stems_2015 LargeTrees_2015	(8)	€ Keep C Setta C Setta	de child layers original tree IE ree ID to -ID ree ID to 0 Old ID attribute		
		Attrit	outes			
Layer + Attri	oute	Value	Conditional	On-line	Off-line	Change old
Trees.Crown volume, m3 Trees.Crown surface, m2 Trees.DBH,mm Trees.Dead, n. hight, m Trees.Dead cr.base, m Trees.Dead cr.base, m Trees.Tree length, m Trees.Crown length, m Trees.Species group Trees.Species Trees.Species not in list Trees.Tree status				Trees.S	pecies group	
		Tag all Untag all	Tag all Untag all	Tag all Untag all	Tag all Untag all	Tag all Untag all
	V OK	× 0	ancel	<u>? H</u> elp		

Preparation of validation scheme for repeated measurement

Field-Map support of repeated measurement in the field covers following steps:

Step 1: Finding plot center

In case of hidden plot numbering i.e. when plot is not visibly marked in the field it is necessary to navigate to the plot center. Navigation is done using the above described navigation tools to the plot center. The navigation is usually ensured with an accuracy of several meters and therefore Field-Map identifies the plot center using the existing map of tree positions. Using several trees that can be distinguished both on the map and in the field it is possible to identify the plot center with accuracy better than 10-20 cm.



Finding plot center using existing map of trees

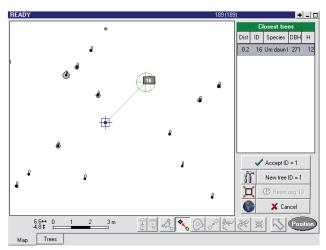
Step 2: Recovering tree numbers

Re-establishment of tree numbers is necessary in order to keep time series of measurement on the level of individual trees. In case of so called hidden tree numbering the trees can be identified using tree co-ordinates and also tree description.

Recovering of tree numbers uses the same procedure as mapping of trees. Get equipment positioned, start tree mapping and shoot with laser rangefinder to a tree. Upon shooting to the tree Field-Map map shows a trace of the laser beam (from equipment position to the target) and a circle of search tolerance.

Due to the accuracy limits of measurement equipment it is hardly possible to reach exactly the same co-ordinates of target trees when measuring to the target position on the tree trunk surface. In practice there is always some difference in terms of centimeters. Hence, a direct identification using tree co-ordinates is not possible. Therefore, Field-Map uses a search tolerance for searching neighboring trees.

In practice, shooting to every tree is seldom needed. Especially in less dense forest stands it is possible to identify trees visually and click on the tree position just by pen into the map. If a new (ingrowth) tree is mapped then it is necessary to give it a new ID.



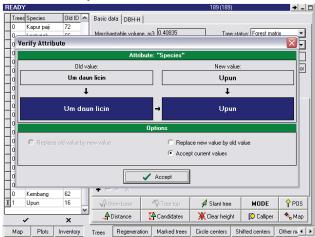
Recovering tree numbers

If a tree position has been mapped incorrectly in the previous measurement, Field-Map offers a "Move tree" function to correct the tree position. A description of any change done to the old map layer is automatically stored in OldChangesLog table, which is a part of the Field-Map project.

Step 3: Attributing

On-line verification is run automatically whenever the attribute value has changed. The new value is compared with the old one and if a difference is identified, a confirmation dialog appears. The user then has three options to choose from:

- Both the old and the new value are accepted, i.e. the change is approved and recorded
- The old value is found to be correct and the new value is replaced by the old value
- The new value is found to be correct and the old value is replaced by the new one; in such a case, the description of the change is automatically recorded in the OldChangesLog table ensuring that all changes to the old data are described accordingly and can be reversed if necessary.



Resolving changes of attribute values

Validation of data

Verification and validation of data is done using built-in tools and user-defined checks. The data passes the following steps of validation:

- 1. Locking layers and attributes
- 2. Min/Max values
- 3. Lookup lists and conditional lookup lists
- 4. Conditional layer appearance
- 5. Verification of data of repeated measurement
- 6. Identification of missing data
- 7. Complete check of database integrity
- 8. User-defined rules (scripting)

Some of these steps prevent entering invalid data, the others enable user to identify inconsistent data. Most of the data validation routines are performed in the field. Thus the data is validated during fieldwork and checked before the field team leaves the monitoring plot. The system of data validation can be fully adjusted according to the specific methodological requirements. User-defined scripts can be connected to OnValidate and OnChange events which automatically run when data is entered or edited. Thanks to the comprehensive possibilities of Field-Map Object Pascal scripting, it is possible to perform simple or complex calculations and validations that compare values of selected attributes with other relevant data.

User-developed extensions and scripting

Field-Map represents an open system that can be adjusted by users in many ways. The most important adjustment channel is accessed through "Field-Map extensions".

Field-Map uses its own scripting language based on the Object Pascal programming language. User-written scripts for additional, user-defined functionality (on-change, on-validate events, ondemand routines), written in Field-Map Object Pascal, allow adjustments of data collection routines.

On-demand extensions and user-defined data forms can also be prepared in a form of dynamic libraries (DLL). The predefined headers of these libraries enable integration of the extensions within Field-Map.

Synchronization

Synchronization procedure serves to share data and changes made to project structure and lookup list definitions in one (usually admins) project with other project database. It is useful especially when managing extensive project, when there are many field teams working on different parts of a study area or inventory plots. Synchronization also enables to share data collected in the field, to assign/remove plots to be processed by individual research teams, to send files and text messages, etc. Synchronization ensures consistency of database structures of individual Field-Map projects.



Synchronization procedure

Data processing tools

Field-Map itself has functionality for preprocessing of data (Field-Map Data Processing Tools):

Calculation of missing tree heights

Usually only part of the trees is measured for the height during fieldwork. Field-Map provides tool for modeling of relationship between diameter at breast height and tree height by species (and strata if required). Based on the model which is parameterized for measured sample trees it is possible to calculate height for those trees which were not measured in the field. Support of user defined height curve functions (models).

Tree-volume calculation using user-defined volume equations

Volume calculation based on German local volume equations can be performed already during field measurement using user-defined scripts connected to OnChange event of relevant attributes. The other option is to calculate tree volumes during data processing phase.

User-defined classification

Continuous data of field measurement can be grouped into classes according to the userdefined classification scheme. Classification is often used for diameter distribution, age distribution etc.

User-defined re-classification

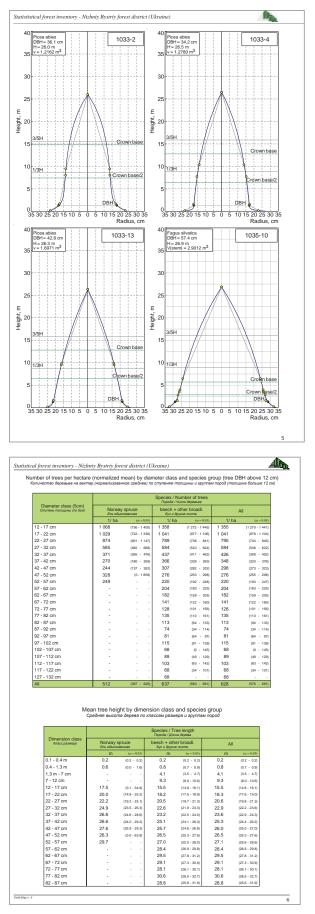
Classified data can be re-classified according to the user-defined re-classification scheme. Typical example of re-classification is grouping of the species into species groups.

Aggregation

Minimum, maximum, count, total, sample variance, standard deviation, standard error, mean and median can be calculated. It is for instance possible to calculate mean and standard error of tree defoliation by monitoring plots and store resulted values into relevant attributes of monitoring plots.


SQL updates

SQL commands can be used within Field-Map Data Processing Tools in order to calculate and store new attribute values. Newly created attributes are automatically added to Field-Map database structure.



Example results of statistical forest inventory



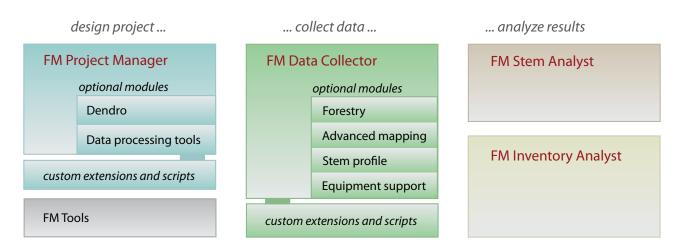


Field-Map software

Field-Map software consists of four separate parts:

- Field-Map Project Manager
- Field-Map Data Collector

- Field-Map Stem Analyst
- Field-Map Inventory Analyst



On top of the basic programs there are additional applications (FM tools) for file conversion and data handling including software module Field-Map Forest3D for 3D visualization. These are delivered together with the main Field-Map applications.

Standard workflow of a Field-Map project is to prepare the database structure in Field-Map Project Manager (FMPM), copy the database (folder with database files) to field computer, use Field-Map Data Collector (FMDC) to collect data in the field, come back from the field, copy the data back to the desktop computer and analyze the data using Field-Map Stem Analyst (FMSA) and/or Field-Map Inventory Analyst (FMIA).

Any other database management systems or geographic information systems can be used to analyze data since Field-Map can export data to a number of industry standard file formats.

Field-Map Project Manager (FMPM)

Using FMPM, the user can easily define a structure of a database (i.e. Field-Map project) based on his/her own methodology.

Within one project, user can define many different layers with many different attributes. Field-Map supports multi-level relational database.

A user can define shape and location of many plots or study sites within a single project.

Using FMPM the project preparation is very fast and intuitive. No programming is necessary to develop a custom software application.

Detail list of FMPM features:

Flexible system

With FMPM you can easily define the shape and size of inventory plots, attributes to be measured in the field, lookup lists with predefined values, mutual relations between attributes and more. Thus the database becomes adjusted to your methodology and not the other way around.

No programming skills required

To develop field data collection projects you need to define database structure of the project. With FMPM you do not need any programming skills to achieve that.

Relational database

Multiple layers arranged in database structure supporting one-to-many, one-to-one and many-to-one relationships.

Open environment

If you want to extend Field-Map capabilities, you can write your own scripts in Object Pascal and embed them in the project.

Number of attribute types

Types of simple attributes include number, string, logical, date, time, picture, movie, voice memo, height, diameter and length.

Then there are lookup tables and conditional lookup tables, which are user defined lists of values.

Export to industry standard formats

Export to MS Access, MS Excel, DBase, XML

Vistor	Atributy visty	Atribute vrstve	žnosti vestvj	v		
Plots (Plochy) 4 Trees (Strome)					Skaypty vest	-
A Trees (Stromy)		Typ ahibutu	Povinté		Označeni	Т
	(Height m)	(Height)	No	Visible	Vyska, m	4
	(CrownBase m)	(Height)	No	Visble	Nasaz koruny, m	
■ Uitality@scadleaves (Vitalita listnatych)	(DeadDBase no	Number	No	Visible	Nas such kor m	
Deadwood [Lezici m/ve dievo]	Cliere Length my	Olumbero	No	Norwahie	Delka shomu m	
Stumps (Parezy)	(Crown Length m)	(Number)	No	Non-sinhie	Delka korury, m	
	Species	Lookup list Inumeric (D)	Yes	Visible	Species	
RegHeightClasses [Vykova bida]	DeadTree	Lookup list (numeric ID)	Yes	Visible	Sour	
RegTreeSpecies (Drevina)	DBH1_mm	Number	No	Read-only	Vyc. tl. 1, mm	
RegDamage (Poskozeni)	DBH2_mm	Number	No	Read-only	Vyc. II. 2, mm	
	BreastHeight_cm	Number	No	Visible	Vyc. vyska, cm	
RegDamagePoint (Poskczeni) Shubs (Kerel	BarkBeetleTree	Cond.lookup list (num ID)	Yes	Visible	Kurovcovy stom	
Transect	Diameter03h_mm	Number	No	Non-visible	Tloustka 1/3, mm	
					+ +	ī
	Definice atributu On-	Change skript On-Validate	ekript P	utuditte sigo	Attribute color	1
	1.5	Ciselnik: (jspi	cier) (Lo	kální)		c
	ID ID		alue		Aktivni	1
	1 Smek at				Yes	
	10 Jede be				Yes	
	50 Buk less 52 Javor m				Yes	

Field-Map Project Manager screen

Support for multiple team field work

Automatically synchronize and backup data from many teams into a single database.

Checking the data

Various data checking routines are included in Field-Map ranging from simple checks such as checking the type of the variable to more advanced checking routines involving values and conditions from more attributes.

Design network of inventory plots

With create set of plots function you can create collection of plots with predefined parameters. You can have different parameters for specific parts of the plot (e.g. concentric circles where trees of certain dimensions are to be measured. Automatic checks are then performed in the field)

Support for repeated measurements

Repeated measurement of trees on permanent plots is supported by number of functions. The previous measurements are dynamically linked to current measurements enabling online verification of the parameters.

Using digital background map

You can define collection of aerial images and shapefiles to show in the background of your map screen.

Conversion between co-ordinate systems

You can convert geographical data from local co-ordinates to any map projection

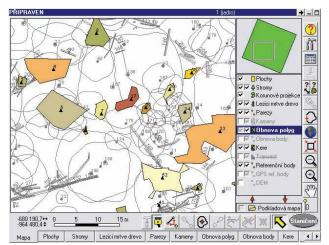
Print project structure

Structure of your project can be printed or saved to PDF for use in your project reports.

Field-Map Data Collector (FMDC)

Having database structure ready you can start the fieldwork immediately.

User interface is automatically adjusted according to the project structure.



Field-Map Data Collector screen

FMDC directly supports field electronic measurement devices (GPS, laser rangefinder, electronic inclinometer, electronic compass and electronic caliper) and gives the user the possibility to map and measure in the field. The basic principle is very simple: the user gets the position (using GPS, map or local co-ordinate system) and using measurement devices it records position and dimensions of trees.

General mapping functionality enables mapping of points, lines and polygons.



Field-Map Data Collector runs in tablet field computers

Special GIS features are used for trees, deadwood and transects. Each entity can be described by attributes.

FMDC has extensive functionality to increase productivity of fieldwork. Continuous georeferencing gives the user possibility of free movement within a plot, number of different methods of tree height measurement simplify work in harsh conditions, etc. After collecting data, the user can immediately verify it, by using visualization and validity checking routines.

Detail list of FMDC features:

Mapping

FMDC is used for mapping basic GIS entities (points, lines and polygons) and also special forestry entities (e.g. trees, deadwood, transect). The mapping can be done using GPS, laser rangefinder and compass electronic tachymeter, drawing by pen on tablet computer or typing the data from keyboard.

Importing digital maps and data

Supported formats are ESRI Shapefiles, ArcInfo Coverages, Digital Exchange Format, FireBird, MS Access, DBase, MS Excel and XML

Detail tree measurement

You can measure horizontal crown projections, vertical crown profiles and stem profiles. Everything is instantly drawn on the screen of the field computer and volumes are automatically calculated.

Mapping of deadwood

Deadwood lying on the ground can be mapped and described by sections. Volume of the deadwood is calculated automatically.

Building polygons from lines

Create topological or non-topological polygons from mapped lines.

Navigation in the field

Use GPS or compass and laser rangefinder to navigate in the field. The combination of laser rangefinder and electronic compass is especially useful under dense canopy.

Checking the data

Check missing or incomplete data. Define what is an error and what is not.

Continuous georeferencing

A set of temporary reference points measured by laser range-finder and marked by reference poles, can be established in the field. It allows the user to move freely within the study area without losing the georeference of the actual measurement point.

User extensions

It is possible to easily connect user defined modules and extended functions (e.g. volume tables)

Repeated measurements

A forest inventory is typically repeated after some period of time. In the second round the trees must be identified and remeasured. There is a number of functions related to the repeated measurements included in FMDC, e.g. identification of the trees by coordinates , on-line checking of the previously measured values, etc.

Transects

Transect (profile diagram) is a virtual line in the forest showing the profiles of trees and tree crowns. You can choose to color tree species, reduce the number of visualized trees by reducing distance from the transect line, etc. Picture of the transect can be exported for use in your reports.

Tree heights

There are 5 modes for tree height measurement and 2 modes for slanted tree measurement. You can choose the optimal one depending on the required accuracy, the desired measurement speed and the local measurement conditions.

Remote diameter measurement

Using a special optical scope combined with laser range-finder you can measure stem or branch diameters in upper parts of the tree.

Various size and shape of plots

You can choose size and shape of sample plots directly in the field or predefine it in the office.

Support of electronic devices

A number of measurement devices can communicate with the FMDC application. These devices can be connected via cable, Bluetooth or radio signal. Typical devices working with FMDC are laser rangefinder with electronic compass or electronic tachymeter, GPS or electronic caliper.



Field-Map Data Collector provides communication with external electronic devices

Segments and concentric circles

FMDC supports division of the plot into several concentric circles. For each circle, you can define a threshold diameter to be measured.

Coordinates systems

Support for conversion between coordinate systems.

Background digital maps

FMDC can display background maps containing vector and/or raster formats.

GIS functions

Other functions for working with maps include: create parallel line, create buffer, create grid, offset line, union polygons, etc.

Synchronization

Synchronization procedure serves to share data and changes made to project structure and lookup list definitions in one (usually admins) project with other project database.

Field-Map Data Collector (FMDC) is available for Windows XP, Windows Vista, Windows 8 and Windows 10.

Field-Map Stem Analyst (FMSA)

FMSA is a software tool used for two main tasks:

- Defining parameters for global stem curve model.
- Defining assortments on the inventory plot.

The parameters for global stem curve model are defined based on measured stem profiles. One can measure sections of felled trees or use so called six point method on standing trees.

Prior to the assortment calculation the stump height can be defined as percentage of the tree height, as a fixed height or can be derived from a specified diameter.

The output of the data analysis consist of:

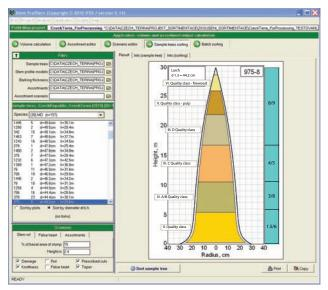
- Global stem curve model for individual species or species groups
- Model statistics
- Charts showing diameter and volume residuals of the model
- Profiles of individual sample stems
- Stem volume calculation

To get sufficient data for the calculations, there are several measurements performed in the field:

- Virtual division of the stem parts based on quality
- Measurement of the branch knot diameters and their count
- Damage classification
- Measurement of heights of stem forks

Assortments module features:

- Definition of assortments
 Dimensions, quality, financial value these are called flexible assortments
- Definition of assortments scenarios
 Preference of certain assortments, allowed damage classes and decay degrees, etc.
- Selection of global stem curve model
- Calculation of assortments broken down by volume classes
- Preparation of data for further evaluation using Field-Map Inventory Analyst



Data is measured in the field using Field-Map Data Collector. Field-Map Stem Analyst is then used in the office for data processing



Field-Map Inventory Analyst (FMIA)

FMIA is a software application for evaluation of statistical forest inventories. It provides user with easy handling and processing of field data databases. Data can be completed, pre-processed and processed in order to obtain final statistical results and output. Automatically generated output consists of classified tables of results and graphs. As option the user may complete the result with methodological remarks, terminology definitions and comments.

FMIA covers the following tasks:

 Calculation of secondary and derived variables using predefined models and inbuilt functions

e.g. calculation of height for those trees which were not measured in the field,

calculating tree volume using user defined or local volume equations etc.

Post-stratification

Aggregation

aggregating data of specific data layers and calculating descriptive statistics;

e.g. summarizing deadwood logs within a plot, calculating mean log volume, sample variance, standard deviation, standard error etc.

Classification

user defined classifying of continuous data values into classes;

e.g. age to age classes, tree diameter into diameter classes, etc.

Re-classification

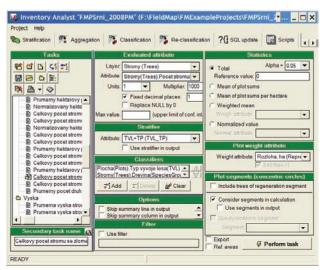
re-grouping of discrete data values; e.g. tree species into species groups etc.

SQL update or scripts

using SQL commands or user defined scripts to create and calculate derived variables.







Field-Map Inventory Analyst screen

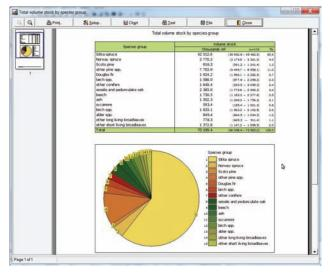
Statistical data processing

The tasks of statistical data processing can be formulated using interactive forms and used repeatedly.

Outputs of calculation are presented in the form of tables and charts. Each task can be supplemented by user's comments, methodology descriptions and definitions.

Main advantages of using Inventory Analyst:

- Easy and fast data preparation (data preprocessing)
- Calculated values are added into the source database
- Easy definition of statistical tasks (import/ export of definitions of the statistical tasks)
- Automatic creating of printable outputs including charts
- Possibility of multilingual outputs



Field-Map Custom Applications

Field-Map provides users with maximum flexibility for versatile use in various projects of field data collection. Apart from those users who use the whole Field-Map functionality and develop their own data collection projects there are also customers who use Field-Map only for specific purposes. For them Field-Map offers so-called custom applications. Every custom application covers a specific task of field data collection, has predefined database structure, scripts, functions and extensions. User can work with custom applications without any limitations



Trees and shrubs inventory base on the cadastral map and aerial photo (custom application FM Green Inventory)



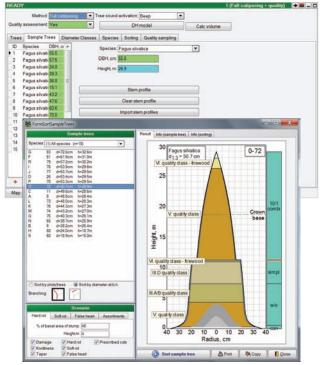
Forest management planning, forestry map, forest management book (custom application CZETAX)



Statistical forest inventory in forest reserves (custom application FVA ForestReserves)

but a further customization of predefined project is limited.

Single purpose custom applications are of course much cheaper in comparison with a full featured Field-Map. A number of custom applications for common tasks of field data collection is available, other custom applications can be developed by IFER-MMS on request. Solutions based on a custom application are primarily suitable for those who work with multi-team projects with repeated field surveys of the same type.



Stand volume calculation and quality assessment (custom application FM TIMBER)



Database and mapping software for parks, gardens and arboretums (custom application FM Cartographer) 23



Field-Map hardware

Field-Map hardware consists of several parts. A field computer running the Field-Map software is the heart of the system. The software provides smooth communication with external devices.

The hardware is usually delivered in sets designed to suit a particular need and can be divided into the following basic categories:

- Rugged field tablet computers
- Range-finders with inclinometer
- Electronic compasses and angle encoders
- GNSS
- Electronic calipers
- Dendrometers
- Electronic poles
- Accessories

..... Laser range-finder

Rhino

This combination of devices is suitable for high precision measurements (with an emphasis on distance measurement precision) taken from one place. It can be used on plots with magnetic anomalies.

Electronic angle encoder ••••••

Rugged tablet computer ...

Computer frame

Carbon tripod



Total weight: 5.8 kg

Hippo

A lighter hardware set for higher number of measurements taken from one place. It enables higher-precision measurements of horizontal angles on plots where a compass cannot be used due to magnetic anomalies.

Laser range-finder

Electronic angle encoder

Rugged tablet computer

Carbon tripod ••



© IFER.cz

Elephant

Wireless connection between the field computer and laser range-finder/compass via bidirectional Bluetooth solution is fully supported by Field-Map software and enables many various working designs. Weight of the equipment as well as the specific working tasks might be distributed between two members of the field team aiming at maximum efficiency of fieldwork.



Stork / Bison

Light equipment with full-featured software held on monopod (Stork) for easy movement in the terrain or on the carbon tripod with the leveling base (Bison)



• GPS

Birdie

A combination of light equipment and full-featured mapping software. Easily operated by a single worker. Together with an optional electronic caliper, this set is a quick and convenient solution for forest management planning measurements.

> Electronic compass and laser range-finder

> > Tablet computer



Electronic caliper

Total weight: 2.5 kg

Hardware components



Getac T800 G2 tablet computer (7-367 to 7-385)

The Fully rugged tablet that bundles outstanding performance and an 8.1 inch display that utilizes the revolutionary LumiBond technology to achieve a display that is more readable, and offers better contrast and more crisp colors. Getac's multi-touch display technology makes the screen respond effortlessly to touch, press, and drag motions.

The T800's compact design is less than 1 inch thick and less than 9×6 inches in size. At just over 2 pounds, this rugged tablet is designed to easily fit ergonomically in just one hand.


The Getac T800 has built-in 802.11ac WiFi, Bluetooth 4.0, and optional 4G LTE Mobile broadband to keep workers connected.

Weight:	950 g (including battery)
Size:	22,7 x 15,1 x 2,4 cm
Power supply:	Li-Ion battery 7.4V 4200mAh
Temperature range:	-21°C to +50°C
Resistance:	dust and rain (IP 65)
Processor:	Intel® Atom Processor x7-Z8750
Memory:	48 GB (opt. 8GB) LPDDR3, 64 GB eMMC (opt. 128/256 GB)
Display:	8.1" IPS TFT LCD HD (1280 x 800), 600 nits LumiBond® display with Getac QuadraClear® sunlight readable technology
Origin:	China

Getac F110 G5 tablet computer (7-350 to 7-366)

The fully rugged tablet with 4th generation Intel® $Core^{TM}$ i7 vProTM technology. Two customizable configurations to fit your need - Basic and Premium.

Weight:	1390 g (including battery)
Size:	31,4 x 20,7 x 2,5 cm
Power supply:	Li-Ion battery 2160mAh x 2 up to12 hours
Temperature range:	-21°C to +60°C
Resistance:	dust and rain (IP 65)
Processor:	Intel® Core™ i5-8265U 1.6 GHz
Memory:	8GB DDR4, SSD 256GB
Display:	11.6" IPS TFT LCD FHD (1920 x 1080) 800 nits LumiBond™
Origin:	China







SXBlue II+ GPS (5-6505) / GNSS KIT (5-6510)

Mapping receiver with good performance in forestry applications and other difficult mapping environments where GPS reception is limited. Working with GPS / GLONASS, RTK and SBAS compatible.

Weight:	487 g including battery
Size:	14,1 x 8,0 x 4,7 cm
Power supply:	Field replaceable Li-ion pack (14+ hours)
Resistance:	waterproof
SBAS Horizontal Accuracy:	< 60 cm HRMS (95% confidence)
Optional RTK Accuracy:	10mm + 1ppm (95% confidence)
Antenna weight (without cable):	125g
Antenna size:	6.6 x 2.7cm
Origin:	Canada

SX Blue PLATINUM KIT (5-6575)

Mapping receiver with good performance in forestry applications and other difficult mapping environments where GPS reception is limited. Working with GPS / GLONASS, RTK, SBAS compatible.

Weight:	481 g including battery
Size:	14,1 x 8,0 x 4,7 cm
Power supply:	Field replaceable Li-ion pack (12+ hours)
Resistance:	waterproof (IP 65)
SBAS Accuracy:	< 60 cm HRMS (95% confidence)
RTK Accuracy:	8mm + 1ppm (95% confidence)
Antenna weight (without cable):	125g
Antenna size:	6.6 x 2.7cm
Origin:	Canada

	SX Blue II+ GPS	SX Blue II+ GNSS	SX Blue PLATINUM
Receiver type	L1/GPS/GNSS	L1/GPS, G1/Glonass, B1/ Beidou, E1/Galileo, QL1/ QZSS	GPS: L1 C/A, L1P, L1C, L2C, L2P, L5 GLONASS: G1, G2, P1, P2 BeiDou: B1/ B2 Galileo: E1BC/E5a/E5b QZSS: L1C/A, L1C, L2C, L5
SBAS support			
Channels	162	162	372
Correction I/O Protocol	RTCM, ROX Format, RTCM V2.3, RTCM V3.2, cmr, CMR+	RTCM, ROX Format, RTCM V2.3, RTCM V3.2, cmr, CMR+	RTCM 2.x, RTCM 3.x, CMR, CMR+, ROX
Data I/O Format	NMEA 0183, RTCM 104, binary	NMEA 0183, RTCM 104, binary	NMEA 0183, RTCM 104, binary
Bluetooth, RS232, USB 2.0			





PPM 10xx (5-9000 to 5-9001)

Very accurate GNSS

, , , , , , , , , , , , , , , , , , ,	
Weight:	130 g
Size:	11,0 x 3,0 x 5,0 cm
Number of channels:	14 up to 555
Temperature range:	-20 oC / +70 oC
GNSS systems:	GPS L1 / L2 / L2C / L2P / L5 Glonass L1 / L2 / L3 / L5 Galileo E1 / E5 AltBOC / E5a / E5b / E6 Beidou B1 / B2 / B3 QZSS L1 C/A / L1C / L2C / L5 / LEX SBAS L1 / L5
Accuracy:	GNSS only (m) 1,5 SBAS (m) 0,5 (WAAS) - 0,8 (EGNOS) DGPS (m) 0,3 PPP (m) 0,05 to 0,30 – depends on data TerraStar-L (m) 0,4 TerraStar-C (m) 0,04 RTK Float Solution (m) 0,05 + 1 ppm RTK Fixed (m) 0,008 + 1 ppm
GPS Protocol	NMEA 0183
Horizontal Accuracy	3.0m 2D-RMS<3m CEP(50%) without SA





TruPulse 200 (4-3910)

Compact and lightweight laser range-finder and inclinometer. Data communication is available through standard serial port or optional via Bluetooth.

Weight:	285 g
Size:	12 x 5 x 9 cm
Power supply:	2 AA batteries
Temperature range:	-20 to +60°C
Resistance:	water and dust (IP 54)
Accuracy (distance):	±20 cm; typical
Accuracy (inclination):	±0.25°; typical
Range measurement	up to 1 000 m; typical
Origin:	Japan



TruPulse 200X (4-3969)

Compact, lightweight and rugged laser range-finder and inclinometer. Data communication is available through standard serial port or via Bluetooth.

Weight:	382 g
Size:	13 x 5 x 11 cm
Power supply:	2 AA batteries
Temperature range:	-20 to +60°C
Resistance:	water and dust (IP 56)
Accuracy (distance):	±4 cm; typical
Accuracy (inclination):	±0.1°; typical
Range measurement	up to 1 900 m; typical
Origin:	USA



TruPulse 360 (4-3950)

Compact, lightweight range-finder and inclinometer combined with electronic compass. Data communication is available through standard serial port or optional via Bluetooth (B).

Weight:	285 g
Size:	12 x 5 x 9 cm
Power supply:	2 AA batteries
Temperature range:	-20 to +60°C
Resistance:	water and dust (IP 54)
Accuracy (distance):	±20 cm; typical
Accuracy (inclination):	±0.25°; typical
Accuracy (azimuth):	±0.5° RMS; typical
Range measurement:	up to 1 000 m; typical
Origin:	Japan



TruPulse 360R (4-3967)

Compact, lightweight and rugged laser range-finder and inclinometer combined with electronic compass. Data communication is available through standard serial port or via Bluetooth.

Weight:	385 g
Size:	13 x 5 x 11 cm
Power supply:	CR123A (3V) Lithium
Temperature range:	-20 to +60°C
Resistance:	water and dust (IP 56)
Accuracy (distance):	±20 cm; typical
Accuracy (inclination):	±0.25°; typical
Accuracy (azimuth):	±0.5° RMS; typical
Range measurement	up to 1 000 m; typical
Origin:	Japan



8x CR123A Li-ion rechargeable batteries + fast charger (for TruPulse 360R and 200X) (4-3973)

Rechargable batteries kit for TruPulse 360R and 200X.

Voltage:	3.7 V
Chemical Composition:	Li-Ion
Туре:	RS123A
Origin:	China



Foliage filter (4-10050)

Foliage filter is optional accessory to TruPulse laser rangefinders. With this filter put on the lense of the TruPulse the device registers only strong reflections such as bouncing the laser beam off the reflector.

Origin:

Japan



Implementation of "Dendroscope" functionality into TruPulse 200, 360 (4-3971) and 360R (4-3970)

The optional reticle for the laser range-finder TruPulse makes it possible to measure tree and branch diameters at various heights. The accuracy of diameters measured by the scope depends on the measurement distance. Usually the measurement error is within 1-2 cm for diameters around 30-50 cm. Moreover, TruPulse Dendroscope has an additional reticle for angle count sampling (basal area factors 0.5, 1, 2 and 4). The Dendroscope provides the functionality of relascope® including automatic slope correction.

Accuracy (diameter): 3%; typical Origin: Czech Republic Field-Map Software & Hardware Catalogue - www.field-map.com

	TruPulse 200	TruPulse 200 Dendroscope	TruPulse 360	TruPulse 360 Dendroscope	TruPulse 360R	TruPulse 360R Dendroscope	TruPulse 200X
Horizontal, Vertical and Slope distance		•	•	•	•	•	•
Inclination and Height	•	•	•	•	•	•	•
Built-in Compass (Azimuth)			•	•	•	•	
Missing Line Routine	2D	2D	3D	3D	3D	3D	2D
Advanced Targeting Modes	•	•	•	•	•	•	•
Built-in Serial Port							
Bluetooth® Communication	•	•	•	•	•	•	•
Remote diameter							
Angle count function		•		-		•	
IP	54	54	54	54	56	56	56

Measurement accuracy *	TruPulse	
Hand supported	5.2 %	
Monopod supported	3.9 %	The a diam 384 h taker supp Varia
Tripod supported	1.9 % © IFER.cz	* Sta agai supp of 20

The accuracy was evalueated by measuring stem diameters from the distance of 15-20 m.

384 hand supported measurements were taken, 671 monopod supported and 384 tripod supported.

Variants evaluated:

- hand supported measurement
- monopod supported measurement
- tripod supported measurement

* Standard deviation of relative differences against the reference measurement (tripod supported measurement from the distance of 20 m)

MapStar TruAngle (4-4300)

The TruAngle calculates a turned horizontal angle that can be referenced to any desired point or direction. It works in conjunction with TruPulse, ForestPro and Impulse laser rangefinders providing the best possible accuracy. The TruAngle is never affected by local magnetic interference.

Weight:	1000 g
Size:	14,2 x 11,7 x 11,7 cm
Power supply:	2 batteries type AA (8 hours)
Temperature range:	-30 to +50°C
Resistance:	IP 54
Azimuth accuracy:	- 0,05° on tripod
Azimuth resolution:	0,01°
Origin:	USA





TruPulse 360R/200X (4-4360) or TruPulse 200/360 (4-4355) Mountng Bracket For TruAngle

TruPulse mountng Bracket For TruAngle

Weight:	85 g
Dimension:	(11.5 cm x 6 cm x 4.5 cm)
Origin:	USA



Aluminium case for TruAngle (4-4302)

Hard, lightweight aluminium case For TruAngle and accessories

Weight:	2.5 kg
Dimension:	45.5 cm x 33 cm x 16 cm
Origin:	China



Criterion RD 1000 relascope (4-20000)

In-scope LED offers adjustable brightness levels and projects a measurement bar scale. Attachable Magnifier can be used in situations that require maximum measurement resolution.

Weight:	500 g
Dimension:	7 cm x 5 cm x 16.5 cm
Operating temperature:	-30° C to +60° C
Power:	3.0 volts DC nominal.
Diameter accuracy:	± 6 mm up to 24 m away
Inclination accuracy:	±0.1°
IP:	54
Origin:	USA



Masser BT caliper Basic (50cm 6-600, 65cm 6-6100, 80cm 6-6200) or Masser BT caliper Mem (50cm 6-6005, 65cm 6-6105, 80cm 6-6205)

The calliper is made of zinc aluminium alloy. The arms are fixed on roller bearings. That makes sure that the arms of the calliper are always perpendicular and the calliper is not underestimating even after many measurements. The calliper can optionally contain programable unit to store and process measured diameters.



	Masser BT Calliper Basic	Masser BT Calliper Mem
Weight [kg]:	1.2	1.2
Material:	Aluminum alloy with Zinc	Aluminum alloy with Zinc
Batteries:	2 AA	2 AA
Operating temp [°C]:	-20 to +40	-20 to +40
IP:	67	67
Accuracy:	± 1 mm	± 1 mm
Measuring range alternatives [mm]:	0-500, 0-650, 0-800	0-500, 0-650, 0-800
Internal memory:	no	yes
Masser software:	no	Masser Loader
Display:	128 x 64 (LCD)	128 x 64 (LCD)
Bluetooth:	yes	yes
Origin:	Finland	Finland

38



Manual callipers Codimex S1 (6-6451 to 6-6456) and S2 (6-6500 to 6-6505)

Popularly called as a "2 in 1" version with an additional removable handle. With the handle it is ideal for standing tree measurements, and when need to measure lying tree, simply unscrew the additional handle.

Available sizes:	40, 50, 60, 80, 100 and 120 cm
Weight:	40cm - 540g, 60cm - 630g, 80cm - 730g, 100cm - 880g
Material	light aluminum alloy
Colours:	blue, black and bright orange
Scale:	high resistant to tear off, on three sides



O.

Reference pole, 2 m (3-2200)

Measuring pole is used in measurements with laser, where reflective targets are needed.

Weight:	400 g
Length:	2 m
Transport length:	1 m

Circular reflector for reference pole (with protection) (3-3104) or Circular reflector with sharp tip (for fixing on the bark) (3-3106)

Circular reflector with metal clamp. Lasers can bounce off the circular reflector up to 50-60 m.

Weight:	110 g
Size:	9 cm diameter
Origin:	Czech Republic



Plastic cylindrical reflector for reference pole (3-3210)

Cylindrical reflector with plastic clamp. Lasers can bounce off the cylindrical reflector up to 30-40 m.

Weight:	53 g
Size:	6 cm diameter and 8 cm height
Origin:	Czech Republic



Bubble level for reference pole (3-2221)

Level to be attached to basic measuring pole.

Weight:	42 g
Diameter:	2 cm
Origin:	Czech Republic







Height of the reflective target can be adjusted up to 5 m.

Weight:	max 2700 g
Maximum length:	5,0 m
Minimum length:	1,7 m
Origin:	China



Reflective prism (inc. mounting to telescopic pole) (3-3400)

Lasers can bounce off the prism from the distance up to 200 m.

Weight:	410 g
Size:	7 x 5 cm
Origin:	Czech Republic



Telescopic main pole extension for reflective prism (3-2110)

Extension to be used together with telescopic measuring pole.

Weight:	145 g
Length:	18 cm
Origin:	Czech Republic



Carbon tripod with leveling base (3-1081)

Light and durable carbon fibre tripod with leveling base and pole extension.

Weight:	1506 g
Minimum height:	20 cm
Maximum height:	145 cm
Load capacity:	10 kg
Origin:	Taiwan



Panoramic head for carbon-fibre tripod (3-1082)

Easy to turn 360 degree and fix head for tripod.

Weight:	280 g
Origin:	Taiwan





Weight:	400 g
Length:	260 mm
Origin:	Czech Republic





Aluminium telescopic monopod (inc. modification for Tru-Pulse monopod bracket) (3-1015)

Robust three section, aluminum monopode with rubber grip and quick leg lock system.

Weight:	700 g
Minimum height:	62 cm
Maximum height:	160 cm
Load capacity:	10 kg
Origin:	Italy

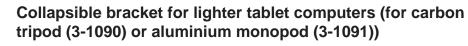


TruPulse tripod/monopod "L" bracket (inc. TruPulse mounting plate assembly) with calibration support (4-6402)

Tripod/monopod mounting for TruPulse laser range-finders with 90 degrees rotation for easy calibration.

Weight:	332 g (for TruPulse 360R and 2 313 g (for TruPulse 200 and 36	
Height:	22 cm	
Origin:	Czech Republic	





Inclinable frame for tablet computer (available for Getac T800, Getac F110 and Panasonic FZ-G1).

Weight:	1500 g
Origin:	Czech Republic





4-point shoulder strap (harness) for rugged tablet computer (inc. sun and display protective cover) (7-390)

Harness for easy computer carrying with the protective cover. The user can keep hands free.

Weight:	510 g*
Size:	27 x 20 cm*
Origin:	Czech Republic

* It may vary (depends on the type of computer)





Cable 4 pin LTI - 4 pin LTI (4-7200)

Cable connecting LTI laser range-finder with MapStar compass module.

Weight:	28 g
Length:	60 cm
Origin:	Czech Republic





Cable 4 pin LTI - DB9 pin (RS232 straight 4-7100, RS232 right angle 4-7150, RS232 hand tightening 4-7160)

Cable connecting MapStar compass module with field computer.

Weight:	38 g
Length:	60 cm
Origin:	Czech Republic





Cable 3 pin LTI - DB9 pin (RS232) (3-10120)

Cable connecting Bluetooth serial line expander with field computer.

Weight:	28 g	
Length:	30 cm	
Origin:	Czech Republic	





Cable 3 pin LTI - 4 pin LTI (3-10110)

Cable connecting Bluetooth serial line expander with MapStar compass module.

Weight:	16 g	
Length:	22 cm	
Origin:	Czech Republic	







Long-lasting, memory-free external Li-Ion battery pack (7-5320) + Battery charger for one external Li-Ion battery, 110V - 240V, (7-5210)

External Lithium-ion rechargeable battery allows to work entire day without need to recharge the computer.*

Voltage:14,4 VCapacity:5 AhWeight:520 gSize:76 x 65 x 37 mmOrigin:Czech Republic



* For further advice, please refer to the Lithium-Ion Battery Maintenance Guidelines leaflet provided by IFER Ltd. together with your delivery.



120W DC Adapter - output 19V (for Li-Ion external batteries) (7-5323)

Suitable for tablets Getac T800 and F110

Input:	9 - 15V (DC), 110 - 240V (AC)
Power:	120 W
Weight:	200 g
Size:	110 x 70 x 20 mm
Origin:	China

Carrying case for reference poles (8-100)

Carring case for 6 segments of reference poles (each segment is 1m long)

Weight:	200 g
Size:	100 x 15 cm
Capacity:	6 segments
Origin:	Czech Republic



Protective and transport case for Field-Map set (8-1110)

Transport bag for whole Field-Map set**

Weight:	3.5 kg
Size:	106 x 46 x 18 cm
Resistance:	Waterproof
Origin:	Czech Republic



** size and weight may vary according to the Field-Map set



Carrying case for tablet field computer (8-321)

The protecting case is made from waterproof fabric. It is supplied with shoulder strap for carrying. It helps to protect computer screen from scratches.

Weight:	180 g
Size:	36 x 29 cm
Origin:	Czech Republic



Field protecting cover for Field-Map on monopod/tripod (laser rangefinder + tablet computer) (8-1000)

Carrying case is made from waterproof fabric. It is supplied with shoulder strap for carrying. It is mainly designed to protect equipment against heavy rain.

Weight:	300 g
Size:	87 x 55 cm
Resistance:	Waterproof
Origin:	Czech Republic



Carrying case/holder for external battery (8-850) or external battery and DC Adapter (8-851) (attached on monopod/tripod)

Carrying bag for external battery (and DC adapter).

Weight:	60 g
Size:	13 x 9 x 4 cm
Origin:	Czech Republic



Carrying case for cylindrical reflector (8-200)

Carrying bag for cylindrical reflector to protect the reflector from scratches.

Weight:	60 g
Size:	13 x 9 x 4 cm
Origin:	Czech Republic

What is IP

The IP Code (or International Protection Rating) consists of the letters IP followed by two digits and an optional letter. It classifies the degrees of protection provided against the intrusion of solid objects (including body parts like hands and fingers), dust, accidental contact, and water in electrical enclosures. The standard aims to provide users with more detailed information than vague marketing terms such as waterproof.

The digits indicate conformity with the conditions summarized in the tables below. Where there is no protection rating with regard to one of the criteria, the digit is replaced with the letter X.

First digit in the IP code	Object size protected against	Effective against
0	-	No protection against contact and ingress of objects
1	>50 mm	Any large surface of the body, such as the back of a hand, but no protection against deliberate contact with a body part
2	>12.5 mm	Fingers or similar objects
3	>2.5 mm	Tools, thick wires, etc.
4	>1 mm	Most wires, screws, etc.
5	dust protected	Ingress of dust is not entirely prevented, but it must not enter in sufficient quantity to interfere with the satisfactory operation of the equipment; complete protection against contact
6	dust tight	No ingress of dust; complete protection against contact

Second digit in the IP code	Protected against	Details
0	not protected	-
1	dripping water	Dripping water (vertically falling drops) shall have no harmful effect.
2	dripping water when tilted up to 15°	Vertically dripping water shall have no harmful effect when the enclosure is tilted at an angle up to 15° from its normal position.
3	spraying water	Water falling as a spray at any angle up to 60° from the vertical shall have no harmful effect.
4	splashing water	Water splashing against the enclosure from any direction shall have no harmful effect.
5	water jets	Water projected by a nozzle against enclosure from any direction shall have no harmful effects.
6	powerful water jets	Water projected in powerful jets against the enclosure from any direction shall have no harmful effects.
7	immersion up to 1 m	Ingress of water in harmful quantity shall not be possible when the enclosure is immersed in water under defined conditions of pressure and time (up to 1 m of submersion).
8	immersion beyond 1 m	The equipment is suitable for continuous immersion in water under conditions which shall be specified by the manufacturer. Normally, this will mean that the equipment is hermetically sealed. However, with certain types of equipment, it can mean that water can enter but only in such a manner that produces no harmful effects.

Field-Map territorial representatives and dealers

EUROPE

Czech Republic, Slovakia

Mr. Pavel Málek IFER-MMS 254 01 Jilove u Prahy, Czech Republic tel.: +420 2 4195 0607 e-mail: pavel.malek@ifer.cz www.field-map.com

Spain, Portugal

Mr. Luis Guada INNOFOR - Ingenieria e Innovacion Forestal S.L. Pintora María Blanchard, nº 2 14011 Córdoba, Spain tel.: +34 639 37 6566 e-mail: info@innofor.es www.innofor.es

Российская Федерация

г. Авдеев Алексей Александрович ООО Компания "Новый Стиль" 150003, г. Ярославль, пр-т Ленина д.15. тел.: (4852) 32-05-24, 32-03-94 e-mail: proftech@newstyle-y.ru newstyle-y.ru

Україна

г. Игорь Букша Харків, Україна тел., факс: +380 57 7078057 e-mail: buksha@uriffm.org.ua

Other European Countries

Mr. Pavel Málek IFER-MMS 254 01 Jilove u Prahy, Czech Republic tel.: +420 2 4195 0607 e-mail: pavel.malek@ifer.cz www.field-map.com

OCEANIA

All countries

Mr. Pavel Malek IFER-MMS 254 01 Jilove u Prahy, Czech Republic tel.: +420 2 4195 0607 e-mail: pavel.malek@ifer.cz www.field-map.com

ASIA

Hong Kong and China

Mr. Christopher Yuen Laser Technology (Asia) Ltd. Unit 6-10, 25/F, Technology Park Sha Tin, New Territories Hong Kong tel.: +852 3583 1125 fax: +852 3583 1152 e-mail: christopheryuen@lasertech-asia.com www.lasertech-asia.com.cn

Malaysia, Bangladesh

Mr. Rames A. Bala IshanTech (M) Sdn Bhd L 16-05, PJX-HM Shah Tower, 16A Jalan Persiaran Barat 46050 Petaling Jaya, Selangor, Malaysia tel.: +603 7931 9471 fax: +603 7931 8471 e-mail: rames@ishantech.net www.ishantech.net

Vietnam

Mr. Hoang Kim Quang ANTHI Vietnam Co. Ltd. Hanoi, Vietnam managers@anthi.com.vn anthi.com.vn

Other Asian Countries

Mr. Pavel Malek IFER-MMS 254 01 Jilove u Prahy, Czech Republic tel.: +420 2 4195 0607 e-mail: pavel.malek@ifer.cz www.field-map.com

AFRICA

All countries

Mr. Pavel Malek IFER-MMS 254 01 Jilove u Prahy, Czech Republic tel.: +420 2 4195 0607 e-mail: pavel.malek@ifer.cz www.field-map.com

NORTH AMERICA

All countries

Mr. Pavel Malek IFER-MMS 254 01 Jilove u Prahy, Czech Republic tel.: +420 2 4195 0607 fax: +420 2 4195 1205 e-mail: pavel.malek@ifer.cz www.field-map.com

SOUTH AMERICA

Chile, Argentina, Uruguay and Paraguay

Mr. Miguel Lara IDAF - Innovación y Desarrollo Forestal tel.: +34 646 64 89 49 e-mail: info@idaf.es www.idaf.es

Colombia

Mrs. Diana Martínez LATAM IFER Sostenibilidad y Sustentabilidad Calle 159 55 14 AP 401 TO Bogota, Colombia tel.: 3165277306 e-mail: diana.martinez@latamifer.com www.latamifer.com

Mexico, Peru and Bolivia

Mr. Jorge Mattos Olavarría MAP GEOSOLUTIONS Jr. Rodolfo Rutté 145 Magdalena del Mar, Lima 17 Lima, Perú tel.: 00511 9950 630 22 e-mail: mattos_olavarria@yahoo.es www.mapgs.org

Other South American Countries

Mr. Pavel Malek IFER-MMS 254 01 Jilove u Prahy, Czech Republic tel.: +420 2 4195 0607 e-mail: pavel.malek@ifer.cz www.field-map.com Field-Map Software & Hardware Catalogue - www.field-map.com

Field-Map is a product of IFER - Monitoring and Mapping Solutions, Ltd.

IFER - Monitoring and Mapping Solutions, Ltd. Čs. armády 655 254 01 Jilove u Prahy Czech Republic www.ifer.cz www.field-map.com

